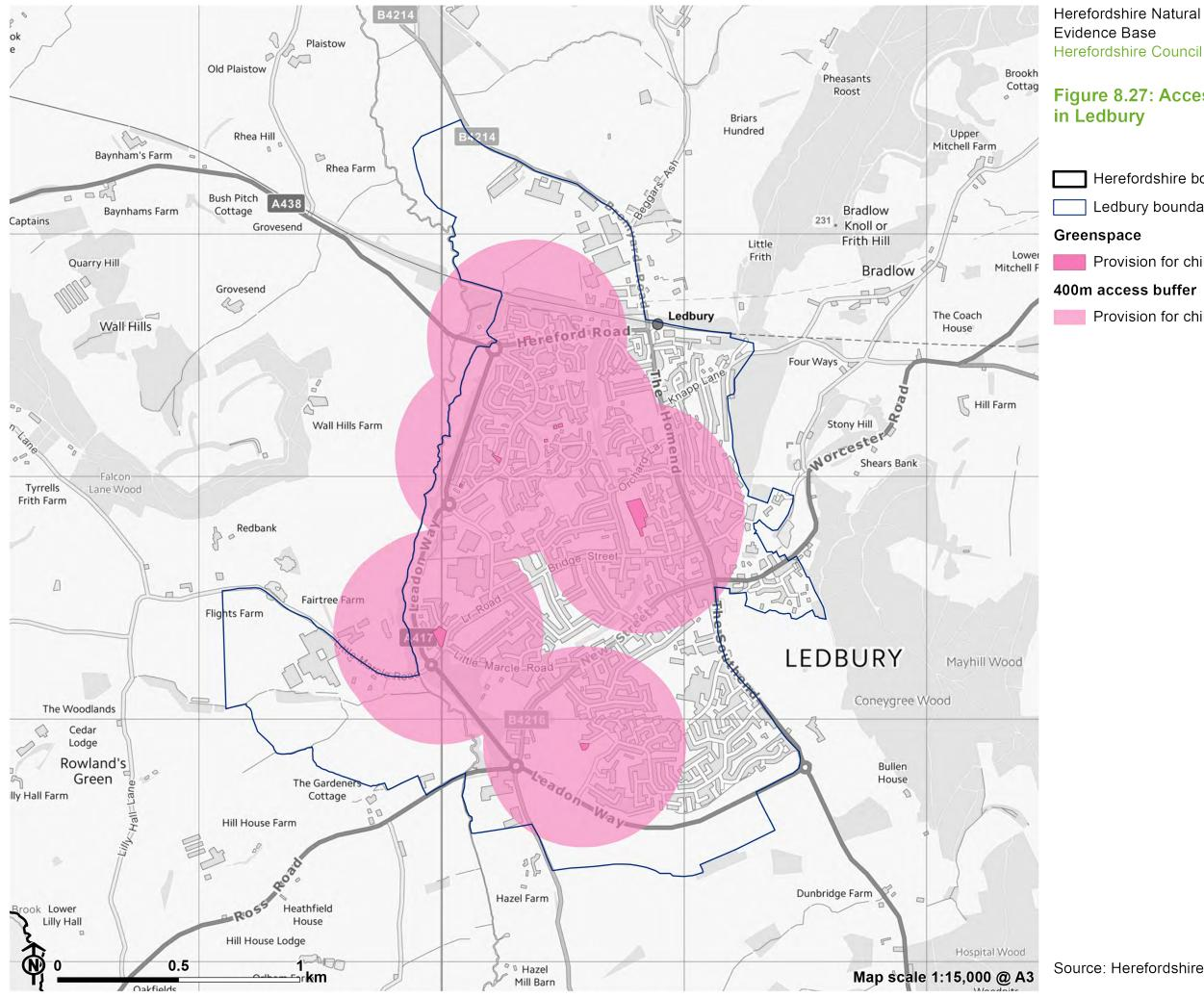


Source: Herefordshire Council, Ordnance Survey

LUC



Herefordshire Natural Environment



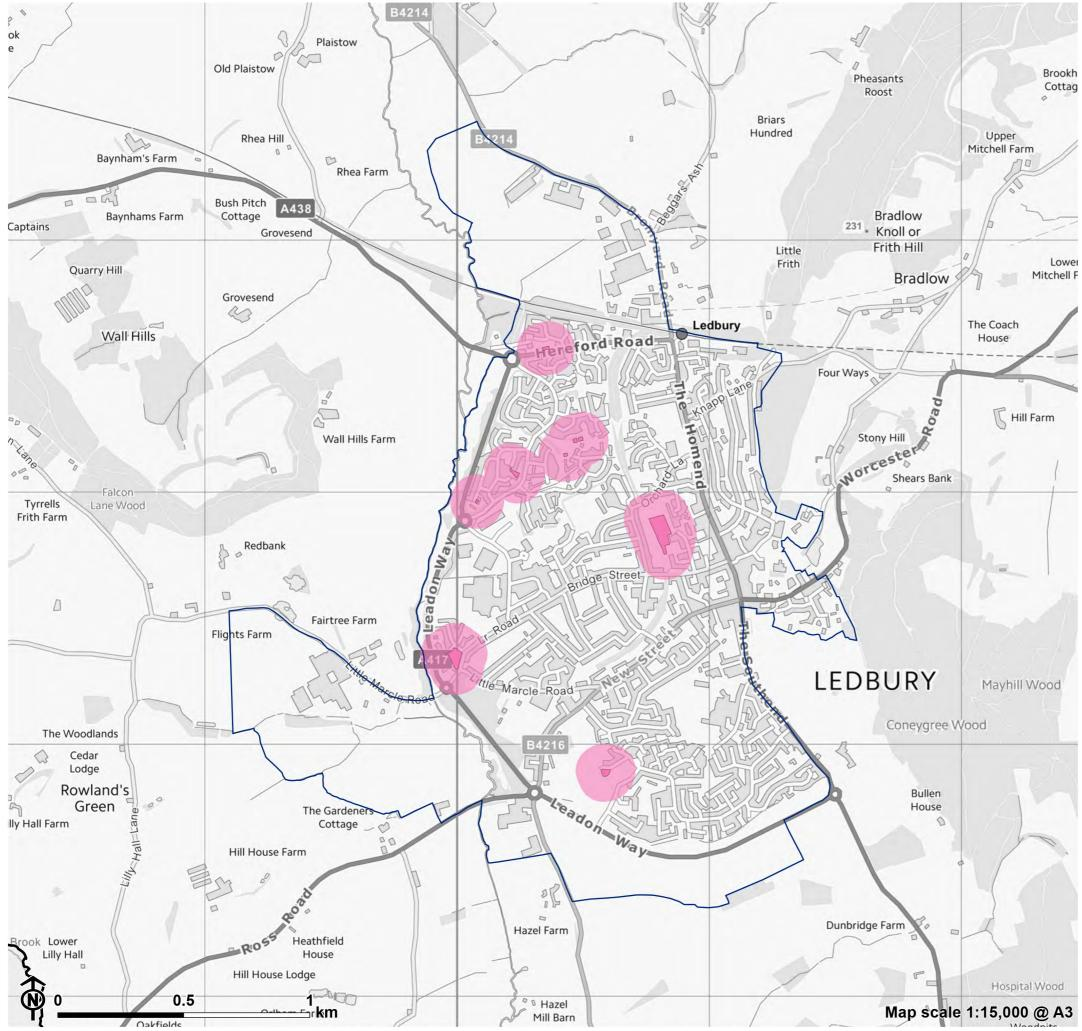
Figure 8.27: Access to local play provision

Herefordshire boundary

Ledbury boundary

Provision for children and teenagers

Provision for children and teenagers buffer



Herefordshire Natural Environment Evidence Base Herefordshire Council



Figure 8.28: Access to doorstep play provision in Ledbury

- Herefordshire boundary
- Ledbury boundary

Greenspace

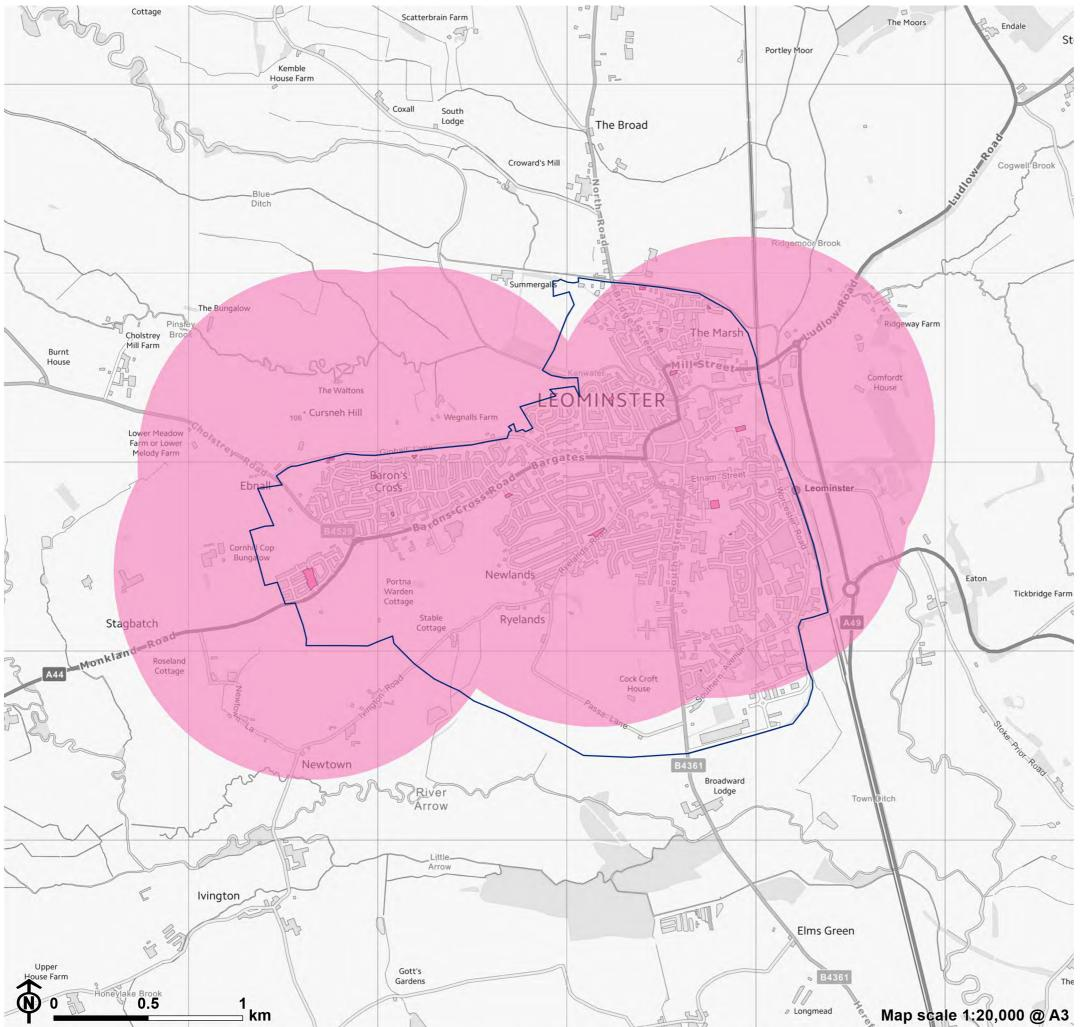
Provision for children and teenagers

100m access buffer

Provision for children and teenagers buffer

Source: Herefordshire Council, Ordnance Survey

Contains Ordnance Survey and derived data © Ordnance Survey license number 100019741. Crown Copyright and Database right 2023.



Contains Ordnance Survey and derived data © Ordnance Survey license number 100019741. Crown Copyright and Database right 2023.

Herefordshire Natural Environment Evidence Base Herefordshire Council



Figure 8.29: Access to neighbourhood play provision in Leominster

Herefordshire boundary

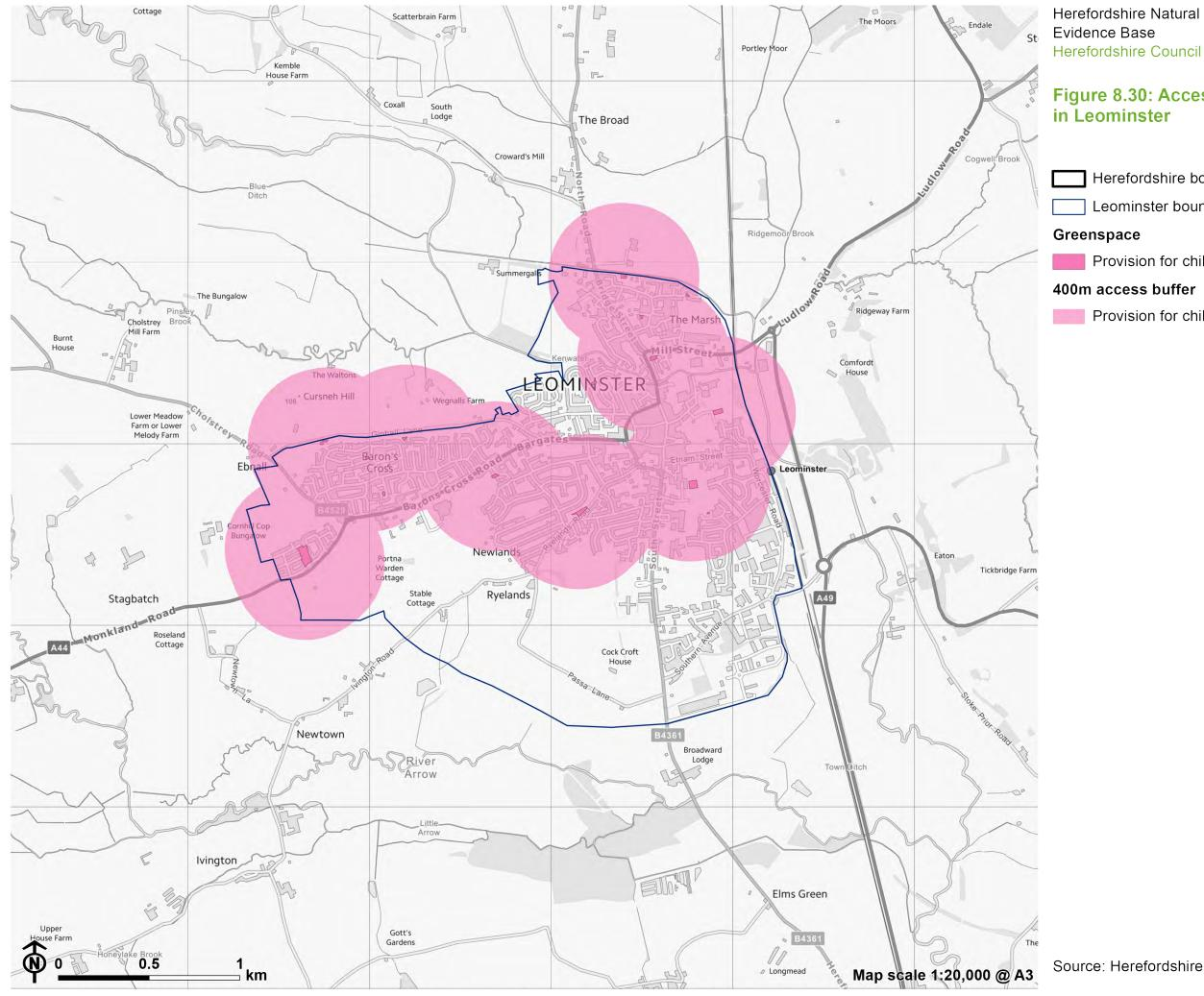
Leominster boundary

Greenspace

Provision for children and teenagers

1km access buffer

Provision for children and teenagers buffer



Herefordshire Natural Environment



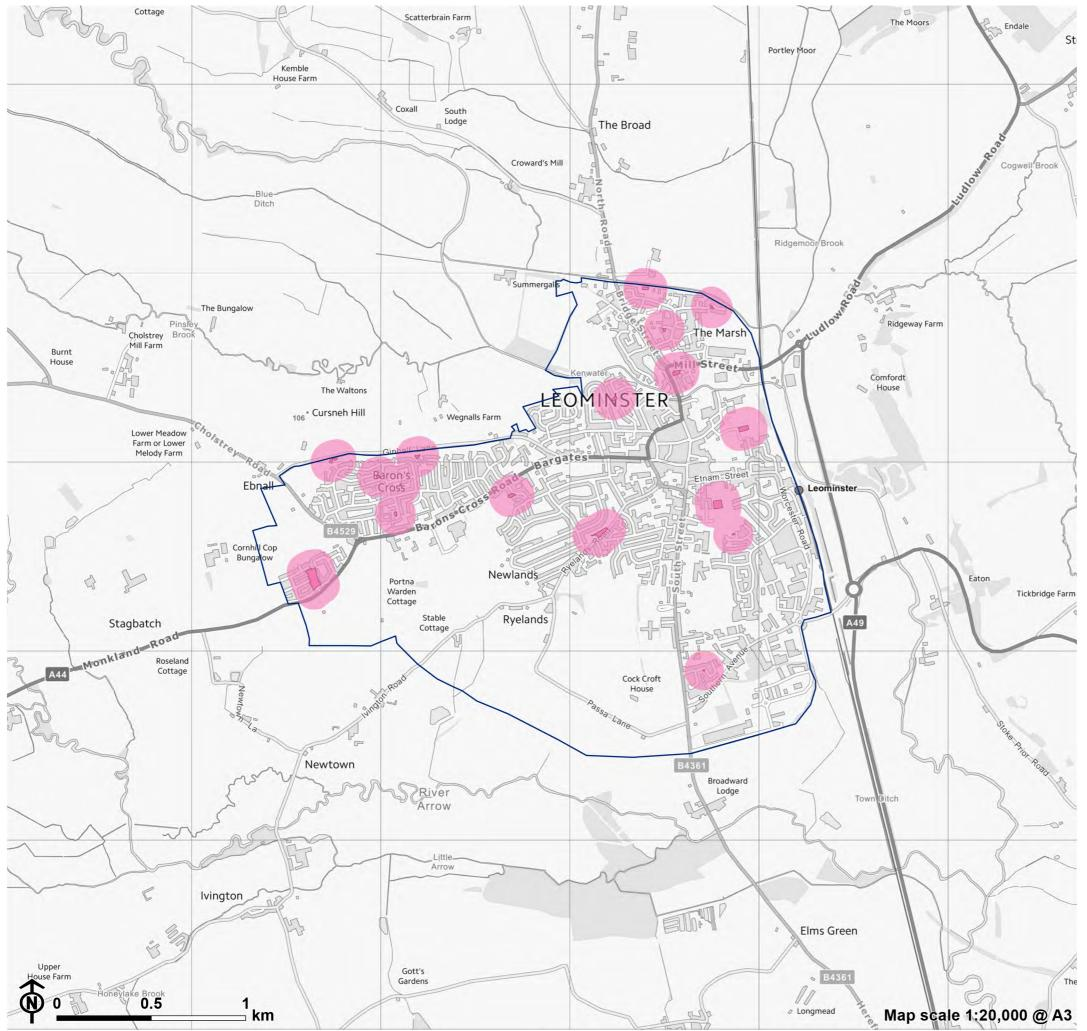
Figure 8.30: Access to local play provision

Herefordshire boundary

Leominster boundary

Provision for children and teenagers

Provision for children and teenagers buffer



Herefordshire Natural Environment Evidence Base Herefordshire Council



Figure 8.31: Access to doorstep play provision in Leominster

Herefordshire boundary

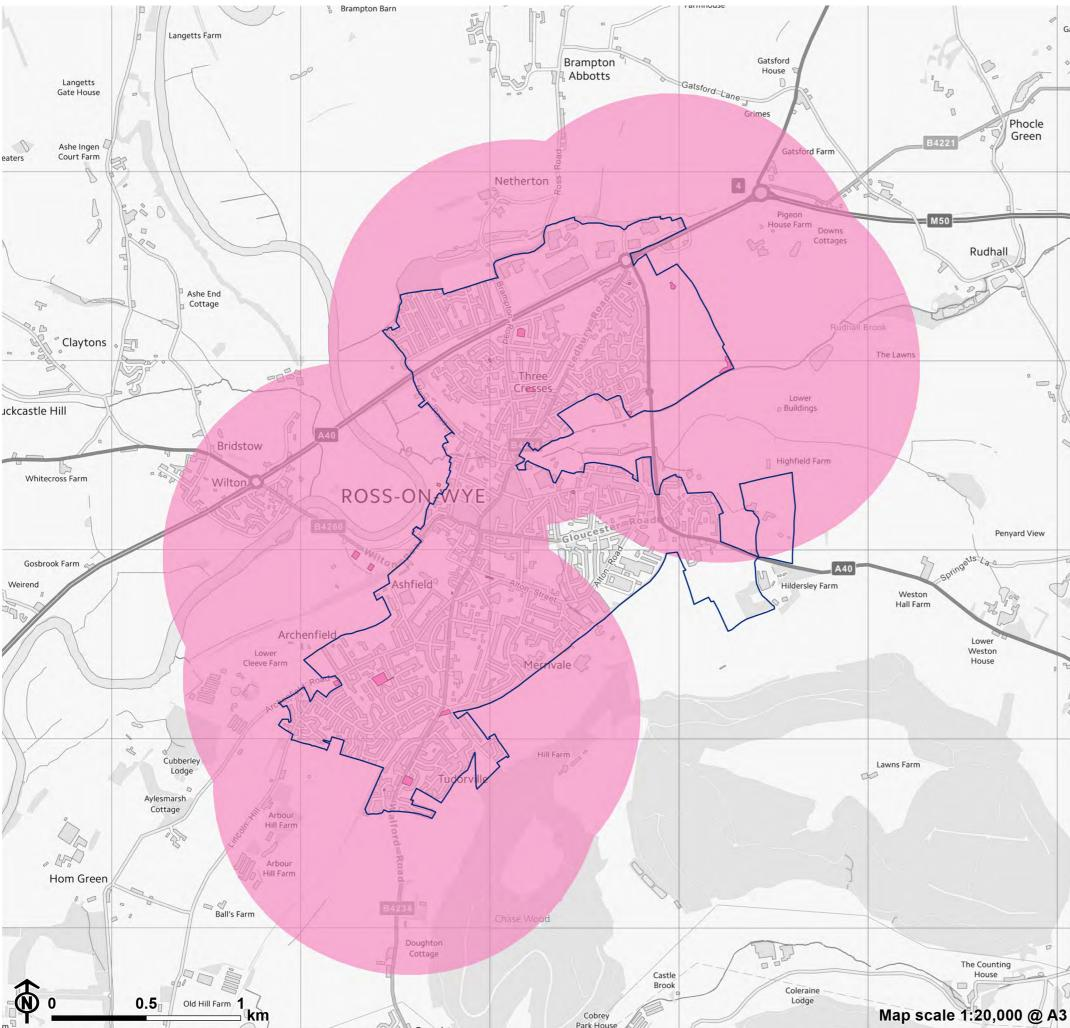
Leominster boundary

Greenspace

Provision for children and teenagers

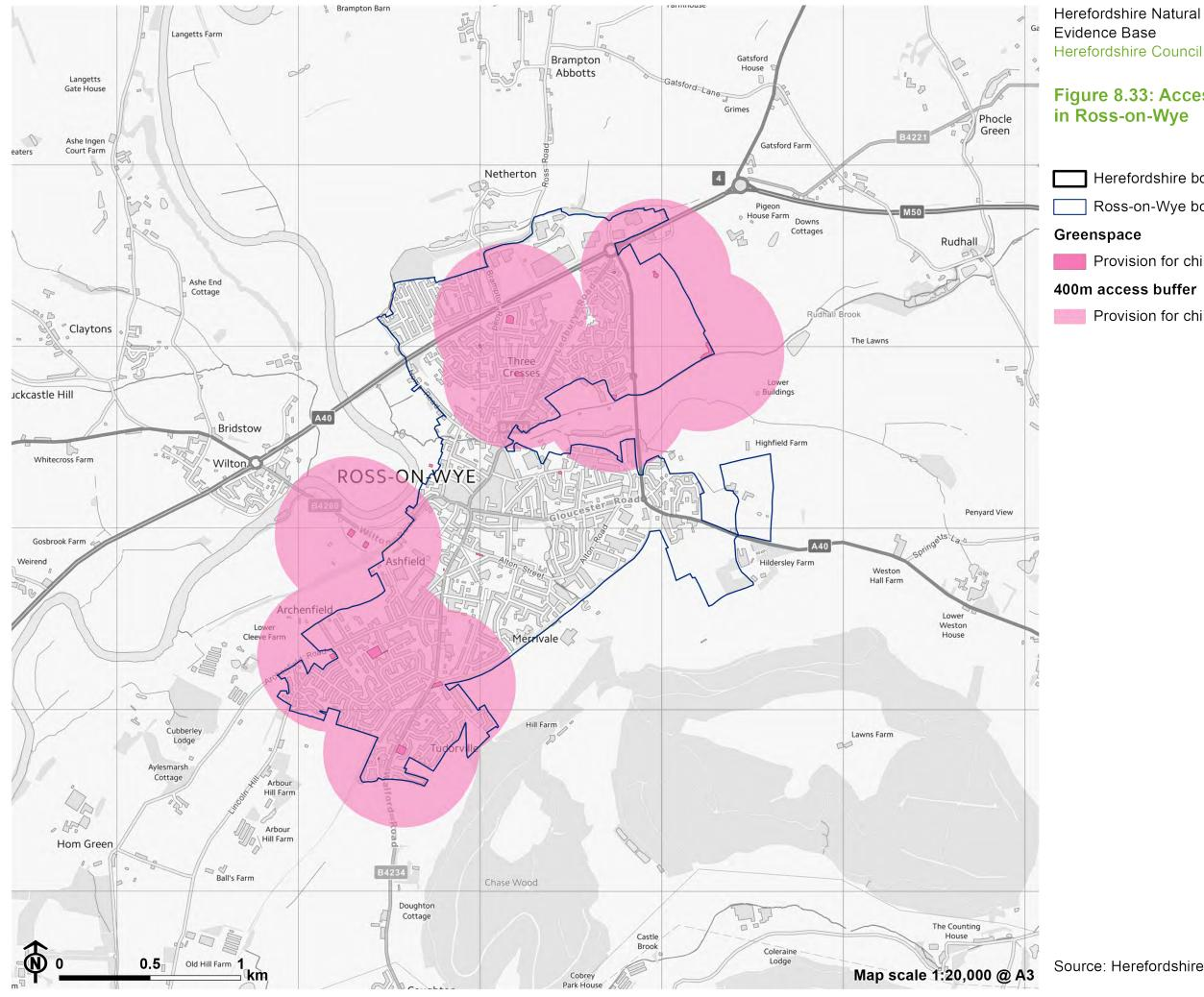
100m access buffer

Provision for children and teenagers buffer



Herefordshire Natural Environment Ga Evidence Base Herefordshire Council Figure 8.32: Access to neighbourhood play provision in Ross-on-Wye Herefordshire boundary Ross-on-Wye boundary Greenspace Provision for children and teenagers 1km access buffer Provision for children and teenagers buffer





Herefordshire Natural Environment



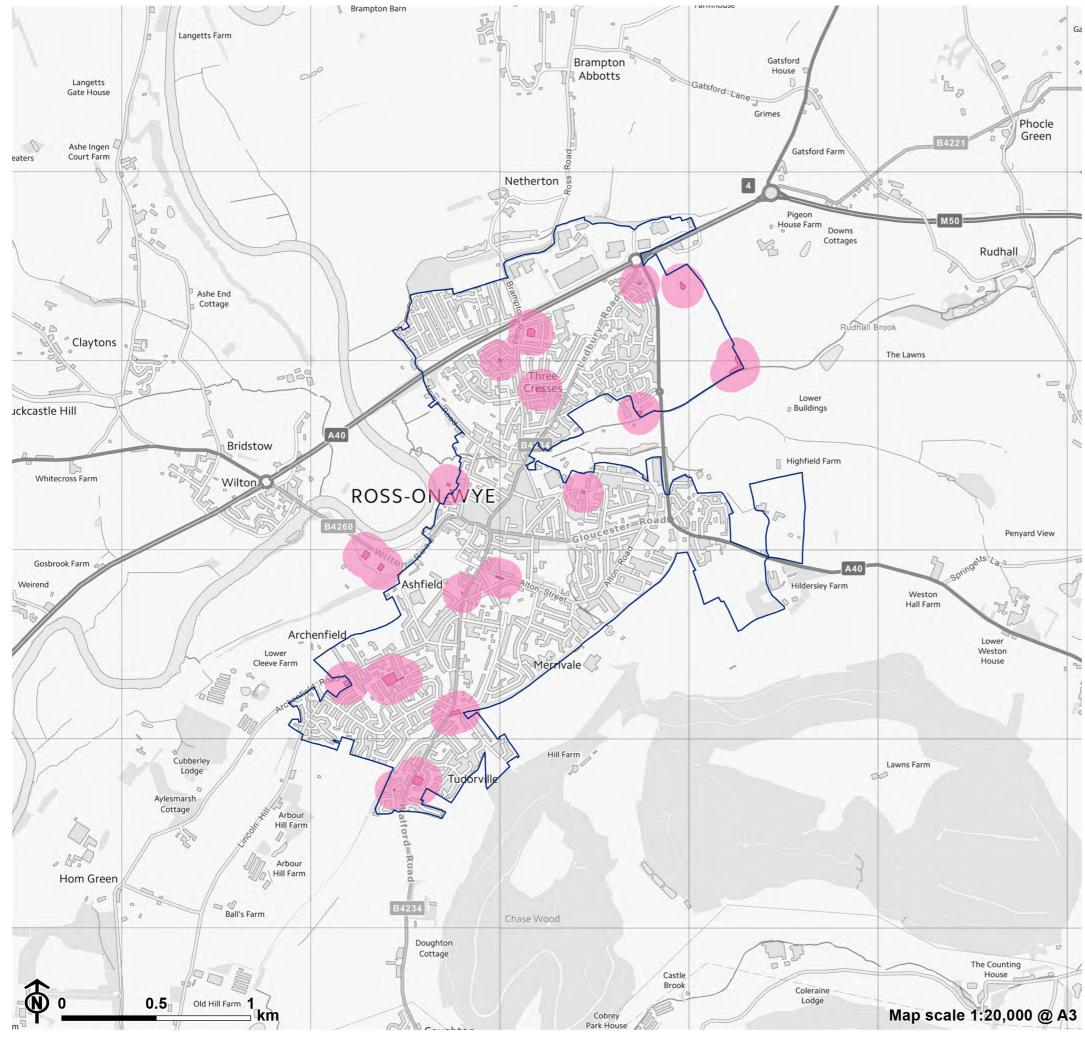
Figure 8.33: Access to local play provision

Herefordshire boundary

Ross-on-Wye boundary

Provision for children and teenagers

Provision for children and teenagers buffer



Herefordshire Natural Environment Evidence Base Herefordshire Council

LUC

Figure 8.34: Access to doorstep play provision in Ross-on-Wye

- Herefordshire boundary
- Ross-on-Wye boundary

Greenspace

Provision for children and teenagers

100m access buffer

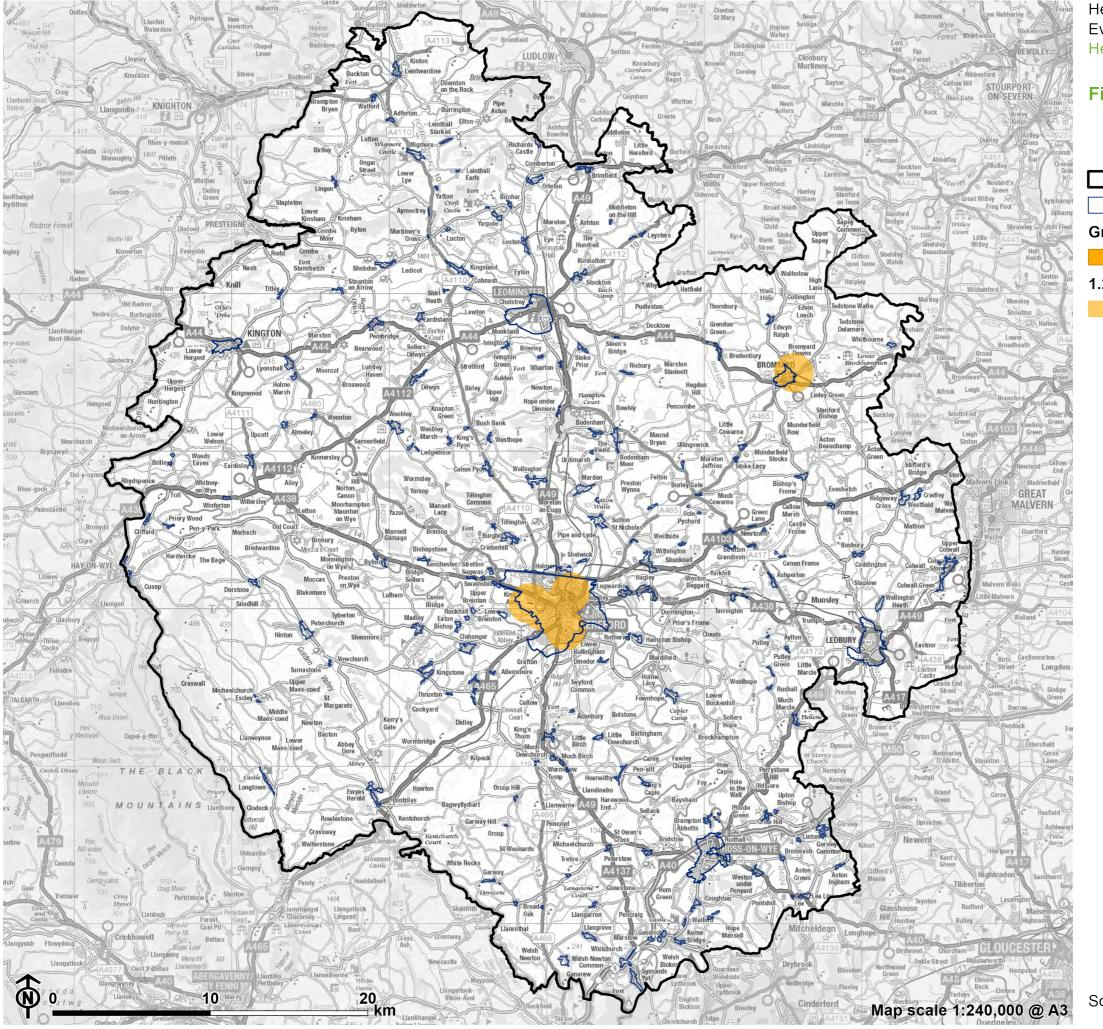
Provision for children and teenagers buffer

Access to allotments

8.17 An access standard for allotments has been set at 1.2km. This is from guidance from the National Society of Allotment and Leisure Gardens (NSALG).

8.18 Figure 8.35 shows the accessibility to allotments across Herefordshire.

8.19 Overall, access allotments in Herefordshire is limited, with most communities outside the allotment catchment area. Hereford and Bromyard are exceptions to this.



Herefordshire Natural Environment Evidence Base Herefordshire Council

Figure 8.35: Access to allotments

LUC

